#### Human Impacts to Coastal Ecosystems in Puerto Rico (HICE-PR):

A remote sensing, hydrologic, ecologic, and socioeconomic assessment with management implications.

Barreto, Maritza; Torres-Pérez, Juan L.; Ortiz, Jorge; Santiago, Luis; Setegn, Shimelis; Guild, Liane; Ramos-Scharrón, Carlos; Armstrong, Roy

Bay Area Environmental Research





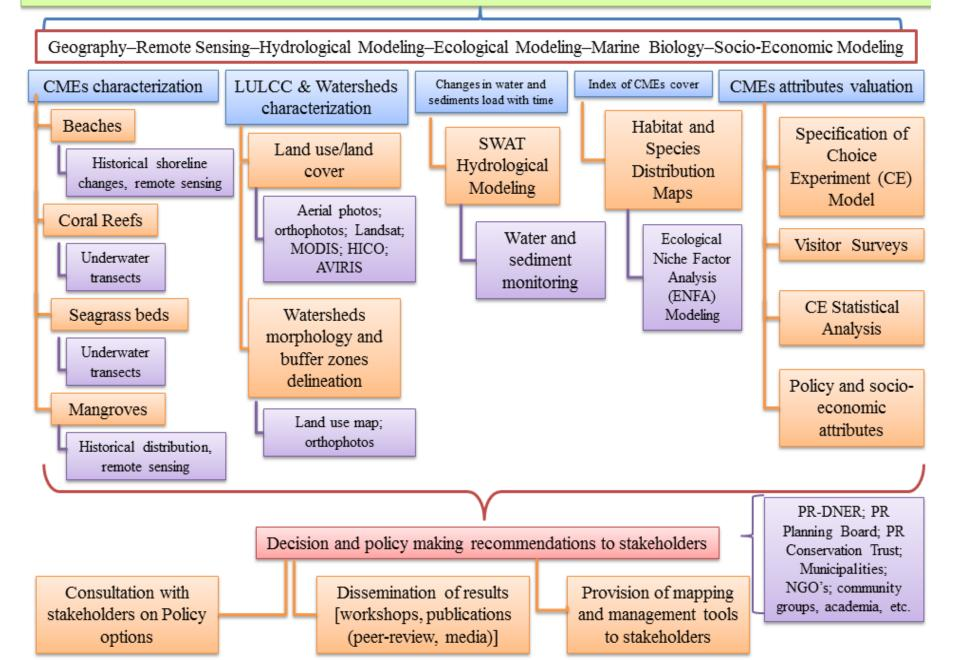
### HICE-PR

#### NASA IDS Grant: NNX14AJ23G

#### Main Goals

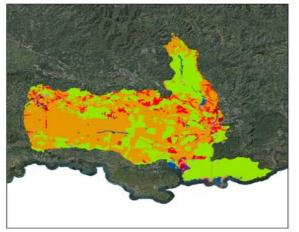
- 1)To conduct an interdisciplinary study using sound mapping technologies and hydrological modeling to infer how anthropogenic activities related to land cover/land use changes (LCLUC) have modified riverine inputs into the coastal and marine ecosystems (CMEs) associated with two priority watersheds in the north (Manatí) and south (Guánica) coasts of Puerto Rico
- 2) To combine outputs from field measurements within CMEs, ecological modeling and economic valuation methods to assess degradation of CMEs associated with the selected watersheds
- 3) To demonstrate the use of these remote sensing and modeling tools to stakeholders (local agencies, managers, community) via workshops allowing for technology transfer and collaboration

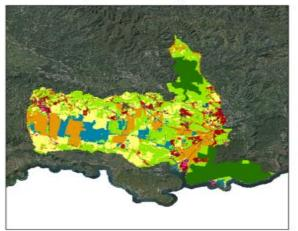
#### How historical land use/land cover changes (LULCC) have modified riverine input in Coastal Marine Ecosystems (CMEs) at the Río Grande de Manatí and Río Loco watersheds in Puerto Rico




#### **Guánica and La Parguera (southwest PR)**

Land Use Change at Rio Loco Watershed (1977 and 2010)







Nahir Cabrera/ March 2015



Source: Lab. Luigi Pierri Calderi, EGP

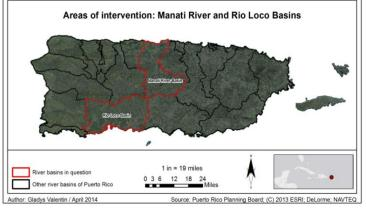




0 1 2

4

6



## Guánica Study Sites – HICE-PR





#### La Parguera Study Sites – HICE-PR



### Present condition at La Parguera-Guánica

- For back-reef areas (La Parguera and Guánica):
  - Dominated by gorgonian plains
  - Average hard coral cover: 0.02-30%, with most sites ~11% cover
  - Significant cover of the encrusting sponge *Cliona*
  - Some reef zones show ~40% macroalgal cover, mostly Dyctiota
  - Dead coral colonies covered by turf or other algae: ~40% in most areas
  - Ongoing 2<sup>nd</sup> Yr of reef characterization (Oct-Nov 2015) show minor coverage of bleached colonies, mostly Acroporids





## October 2015 – La Parguera

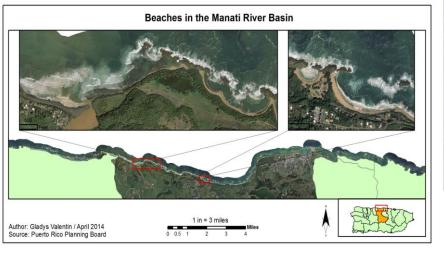


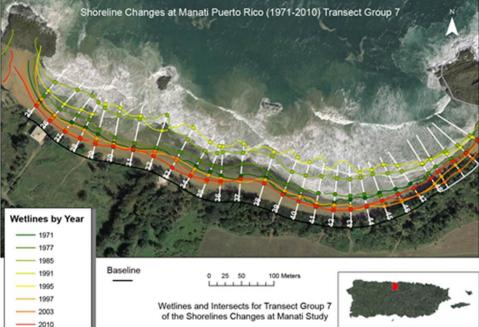






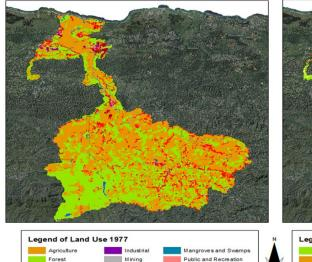
#### Manatí (north coast PR)





Map prepared by Orlando Santaella; Data displayed from Shoreline Study realized by Orlando Santaella, Nahir Cabrera Rios and Maritza Barreto 2014 stoss, E.A., Zichichi, J.L., and Ergul, Ayhan, 2009, Digital Shoreline Analysis System (DSAS) version 4.0 extension for calculating shoreline Analysis U.S. Geological Survey Open-File Report 2006-1278.

#### Land Use Change at Rio Grande de Manati Watershed (1977 and 2010)



Rural Residential

Urban Residential

2 4

8

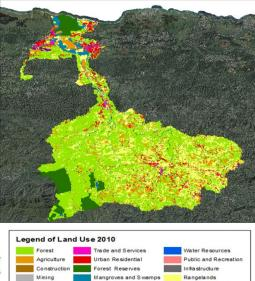
Trade and Services

Water Resources

Nahir Cabrera / March 2015

Beach

In fra structure



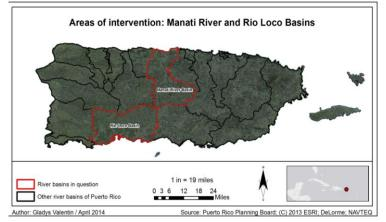
Beach

16 Miles Rural Residential

Source: Lab. Luigi Pierri Calderi

Industrial

12



## Manatí PR – north coast



# Benthic photos from past field observations at Manatí (2010)

Photo: Maritza Barreto

#### River mouth after a rain event (2014)

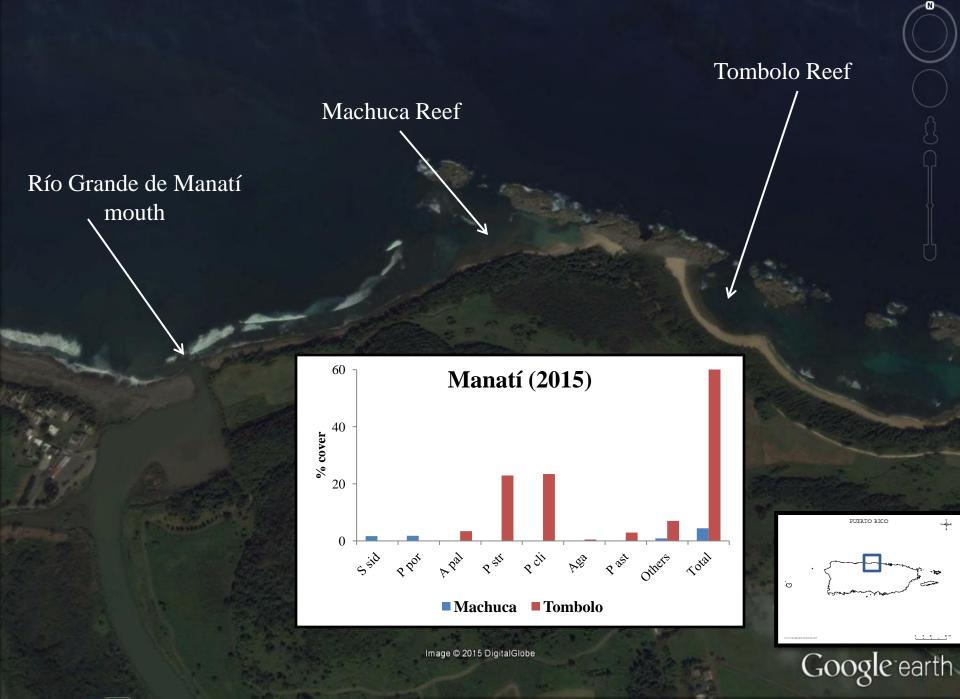






## River plume (10/23/2015)



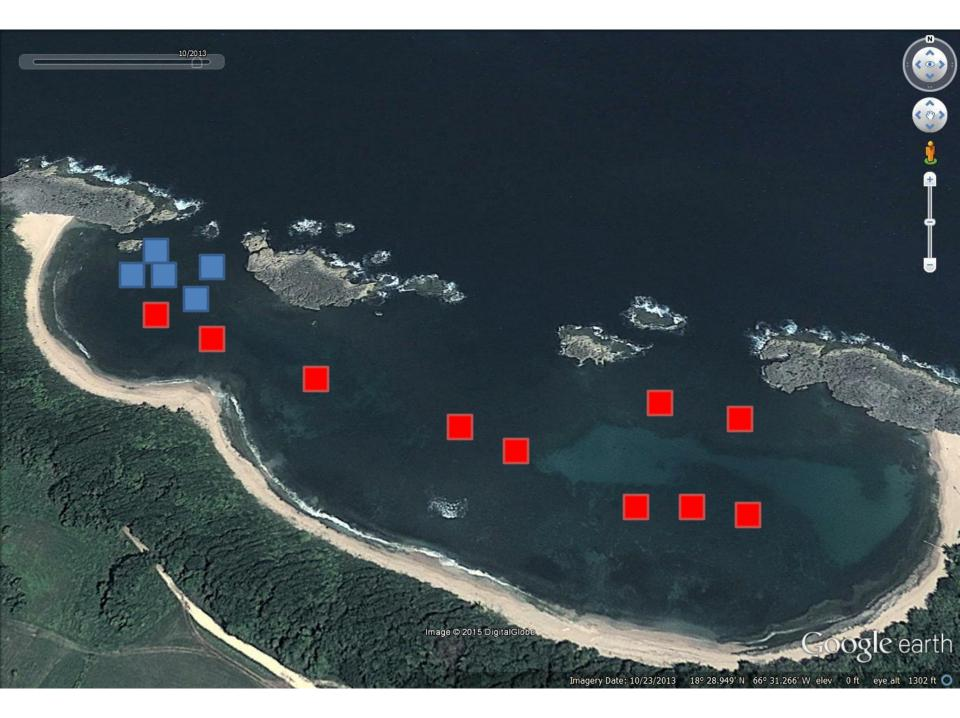


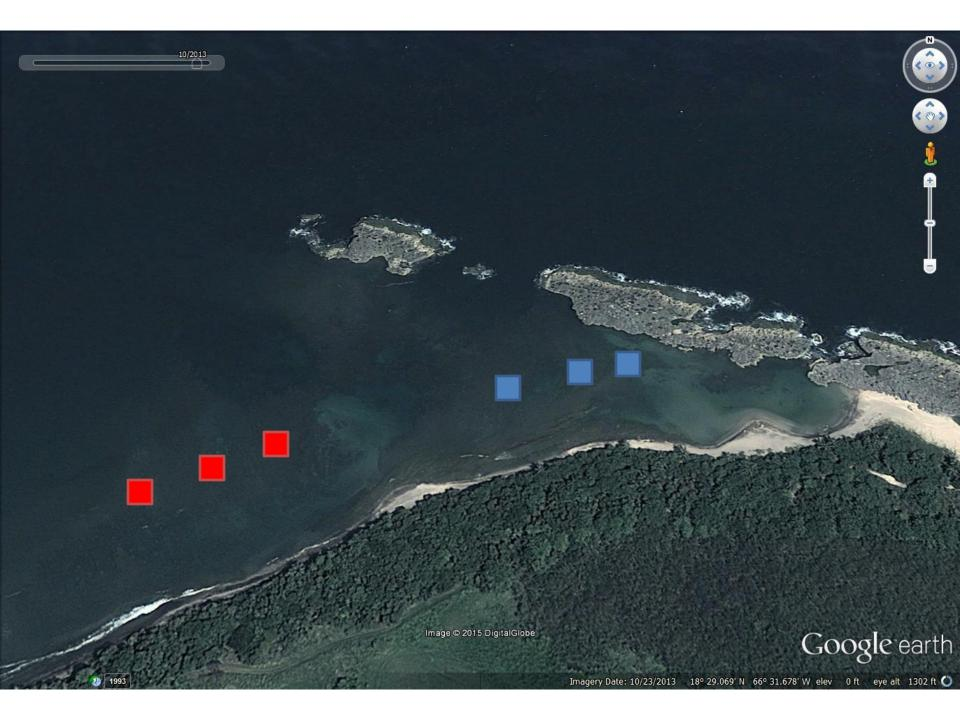
## Tombolo Beach at Manatí



#### April 28, 2015







## Present condition at Tombolo Beach (Manatí)

#### Summary:

- Relatively shallow depth (0-4m); high waves most of the year
- High hard coral cover: 28-60%; average = 35%
- Mostly dominated by Acropora palmata and Pseudodiploria sp. (P. clivosa and P. strigosa)
- Other species include Orbicella annularis, Porites astreoides, fire corals (Millepora sp.), and sea fans (Gorgonia sp.)
- High cover of turf algae on dead coral surfaces
- Extremely low % of diseased colonies, mostly gorgonians










## Present condition at Machuca Beach (Manatí)


#### Summary:

- Very shallow site (<2m depth); high waves most of the year
- Close to the Río Grande de Manatí mouth
- Coral cover: <5%
- Site shows the structure of a relict or old reef (bioeroded dead coral colonies now covered by algae)
- Dominant algae: *Dictyota*, *Padina* and turf










## Tombolo Beach: April 2015



## Tombolo Beach: April 2015



## Beach geomorphology and spectral analysis of beach components

- Side project of HICE-PR (Irma Caraballo's PhD Thesis)
- Spectral characterization of beach components from the vegetation line to the swash zone
- Sediments show river influence (dominance of magnetite and terrigenous near river mouth)
- Found remanents of a relict reef in the swash zone intermingled with beach rock and eolianite



# Thank you!



#### **New Projects**

- USVI: Experimental Program to Stimulate Competitive Research (EPSCoR): Remote sensing of Coral Reef Biodiversity and Water Quality – January 2016, 3 years
- Florida: CORAL airborne mission, late March/Early April
- Guam: CORAL airborne mission, May
- Hawai'i:
  - HyspIRI airborne missions Oct/Nov (Jan 2017?)
  - CORAL airborne mission Nov/Dec

#### Earth Venture: COral Reef Airborne Laboratory (CORAL):

Pacific and Atlantic Caribbean campaign of **low altitude NSF GV flights** with PRISM (hyperspectral) instrument to study reef condition and biogeophysical forcing, 5 years

**HyspIRI:** A single campaign of **high altitude ER-2 flights in 2016 to the Hawaiian Islands, extending from the Big Island of Hawaii to Kure Atoll**, with AVIRIS-Classic and MASTER instruments aboard, 1 year project